

PROTECT YOUR DRINKING WATER

Safe and healthy lives in safe and healthy communities

Ninigret Realty

Pollution Risk Assessment Results

Ninigret Realty, Inc. (PWSID 2674928) is a community water system, located in Charlestown and serving approximately 100 residents daily. The water system consists of one drilled well. Water is pumped from the well to three pressure tanks for water storage and pump control. The last sanitary survey was May 10, 2001. For further information contact Charles Brook at 7 Paupock Run, Westerly, RI 02891.

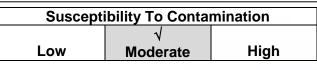
The Source Protection Area is a circle of radius 2,211 feet, or about 350 acres (see Figure 2 on back). It is mostly wooded with some commercial and high density residential development (see Table 1 on back).

Sample Summary (for the previous five years)

- ▲ Bacteria have not been detected.
- ▲ Nitrate levels in groundwater have been consistently low.
- ▲ No violations of the standards for regulated contaminants (excluding bacteria and nitrates) have been identified. However, there have been detections below levels considered acceptable by US EPA. This indicates the need for continued monitoring.

This report summarized assessment results for this water system. The assessment identifies both known and potential sources of pollution occurring in the wellhead protection area, and ranks the well based on the likelihood of future contamination. The goal of this study is to help water supplies, local officials, and residents living in drinking water supply areas to learn more about source water protection. Because groundwater quality is directly related to land use activities, everyone living or working in the wellhead protection area has a role to play in keeping local water supplies safe now and in to the future.

BRACTION CHARLESTOWN CHARLESTOWN CHARLESTOWN CHARLESTOWN CORRECT CORR



Note: A ranking of **MODERATE** means that the water could become contaminated one day. Protection efforts are important to assure continued water quality.

POLLUTION RISKS:

- ▲ Commercial and residential developments are clustered near the well.
- ▲ A road is located near the well, increasing the risks for hazardous material spills and road salt contamination.
- ▲ Sampling indicates that the source is vulnerable to contamination.

Source Water

The focus of these assessments is on public drinking water supply "source" areas—the wellhead protection area that recharges a well or the watershed that drains to a surface water reservoir. Source water is untreated water from streams, lakes, reservoirs, or underground aquifers that is used to supply drinking water.

Source Water Assessments were conducted by the R.I. Department of Health in collaboration with the University of Rhode Island Cooperative Extension (URI CE) under the Rhode Island Source Water Assessment Program. This is part of a national initiative, established under the 1996 Amendments to the Federal Safe Drinking Water Act (SDWA), to foster more comprehensive protection of drinking water supplies at the local, state, and national levels.


PROTECTION OPPORTUNITIES:

- ▲ The majority of the wellhead protection area consists of undeveloped forestland.
- ▲ The town can implement land use controls and programs to protect this wellhead protection area from future high-intensity development.
- ▲ The town and supplier can work with businesses to use best management practices in handling and disposing of potential contaminants.
- ▲ Residents can follow the guidelines on the back to reduce the impact of common household contaminants.

Table 1. High-intensity land uses identified within the source water protection area that have the potential to contaminate drinking water.

Land Use Category	Associated Contaminants ¹	% of Protection Area
% Residential	Nutrients, Pathogens, VOCs, SOCs	19.1%
% Commercial, Industrial, Institutional	VOCs, SOCs, Solvents, Inorganics	14.4%
% Intensive Agriculture	Nutrients, Pathogens, VOCs, SOCs	3.8%

Potential contaminants include nutrients (nitrates and phosphorus from fertilizers and human and animal waste), pathogens (bacteria, viruses, and other microorganisms that can cause disease); volatile organic compounds (VOCs) found in fuels and solvents; synthetic organic compounds (SOCs), such as pesticides and plastics; and inorganics, including metals and other substances that can harm human health in high concentrations.



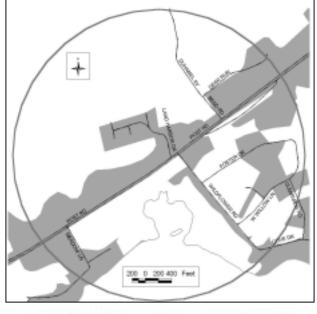




Figure 2. Areas of highintensity land use are shown in dark gray.

What You Can Do To Protect Water Quality

Public Water Suppliers:

- Implement all recommendations in the latest Sanitary Survey.
- Protect undeveloped land within the wellhead or watershed protection area. Work with municipal boards and government as needed to implement land use protection measures and education programs.
- Post signs alerting public to Wellhead or Watershed Protection Area.
- Inspect water supply and protection area regularly for potential pollution sources.

Municipal Boards and Government:

- Develop a groundwater protection plan and ordinance and supporting protective zoning regulations, such as limits of paved surface areas within new developments.
- Incorporate groundwater and source water protection goals into the Comprehensive Plan.
- Implement on-site wastewater management or sewer maintenance plans and ordinances.
- Develop programs for land acquisition, conservation easements, or other critical lands protection.
- Adopt a stormwater management plan and ordinance.
- Establish a community education and outreach program that promotes residential pollution prevention and best management practices for the Public Works Department.

Residents:

- Inspect septic systems annually and pump as needed.
- Replace/repair cesspools and failing septic systems.
- A Reduce fertilizer and pesticide use.
- Reduce stormwater runoff by limiting paved surface areas and maintaining good vegetative cover.
- Pick up after your pets.
- Properly use, store, and dispose of hazardous products.
- Properly maintain motor vehicles and fuel storage tanks. Consider replacing underground storage tanks with properly contained above-ground tanks.
- Check all municipal laws that may apply.

Farmers and Landowners: Develop conservation plans on agricultural and forest lands that:

- Reduce soil erosion, sediment, and stormwater runoff.
- Address proper nutrient, manure, pest, and irrigation water management.
- Address proper fuel storage and equipment maintenance.
- Conserve water, improve soil health, and protect surrounding natural resources.
- Check all federal and state laws that apply.

Commercial and Industrial Businesses:

Adhere to all laws, regulations, and recommended practices for:

- Hazardous waste management
- Above- and underground storage tanks
- Wastewater discharge
- Floor drains
- Proper training for all employees

For More Information

R.I. Department of Health, Office of Drinking Water Quality,

(401) 222-6867, www.healthri.org/environment/dwq/Home.htm

URI CE Home*A*Syst Program (401) 874-5398, www.uri.edu/ce/wq

URI CE Nonpoint Education for Municipal Officials (401) 874-2138, www.uri.edu/ce/wq

Local Municipal Boards and Government, contact town/city hall

R.I. DEM Office of Water Resources (401) 222-4700, www.state.ri.us/DEM/programs/benviron/water/index.htm.

USDA Natural Resources Conservation Service and Conservation District Offices,

(401) 828-1300, www.ri.nrcs.usda.gov

